# What would happen if the Mississippi River changed its course to the Atchafalaya?

Y. Jun Xu, yjxu@lsu.edu School of Renewable Natural Resources, Louisiana State University, Baton Rouge, LA 70803, USA

# Historical Avulsions of Mississippi River

The Mississippi River has changed its course many times in the past. In the first half of the 20<sup>th</sup> century, flow volume of the river into the Atchafalaya was rapidly increasing, which could have led to a significant change in its course again.

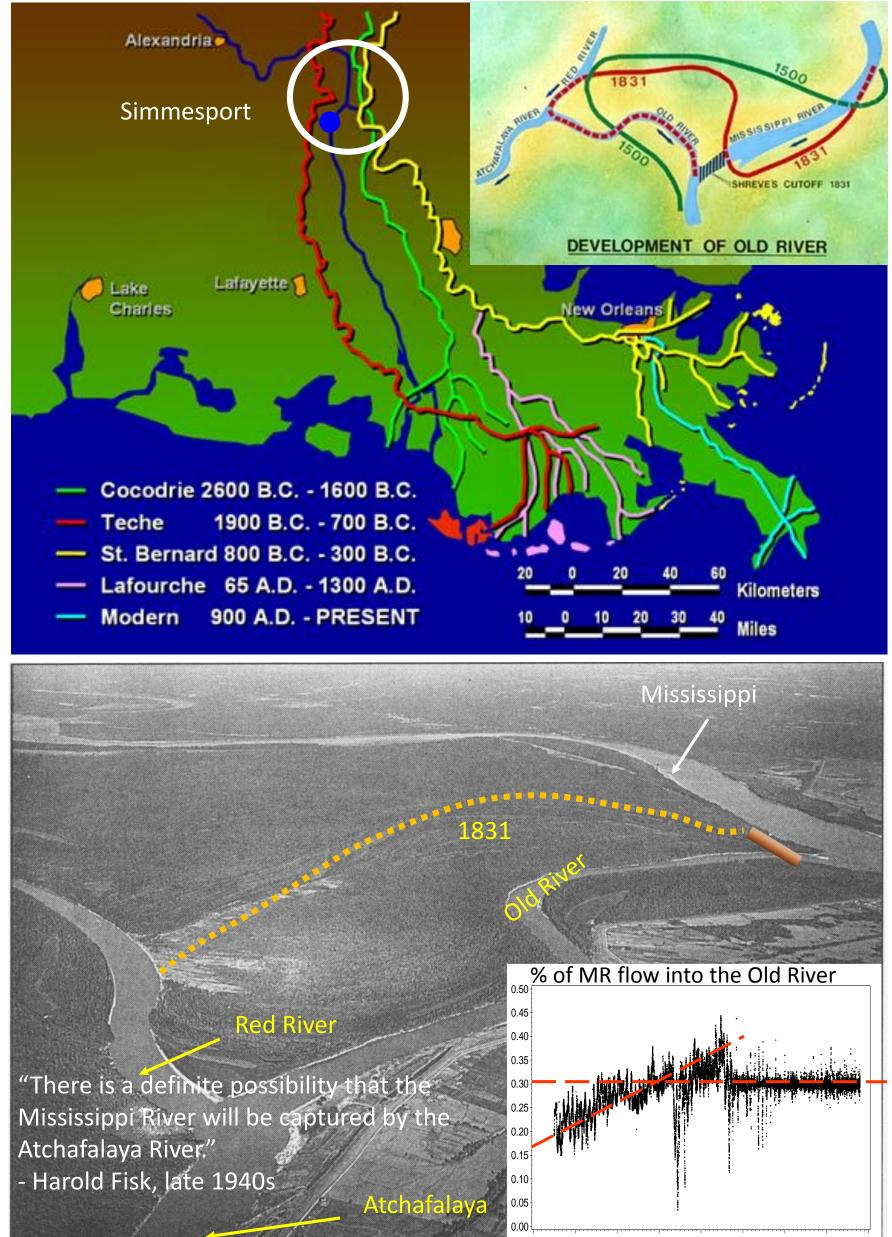


Fig. 1 Ancient and modern courses of the Mississippi River (top) and the Mississippi-Atchafalaya System in the 1940s (bottom).

# **Current Course and Control Structures**

To prevent the Atchafalaya River from completely capturing the Mississippi River flow, a complex of control structures, also known as the Old River Control Structure (ORCS), was built in the 1960s and was extended in 1980s. The ORCS regulates the flow of water, but it does little to address sediment moving downstream in the Mississippi.

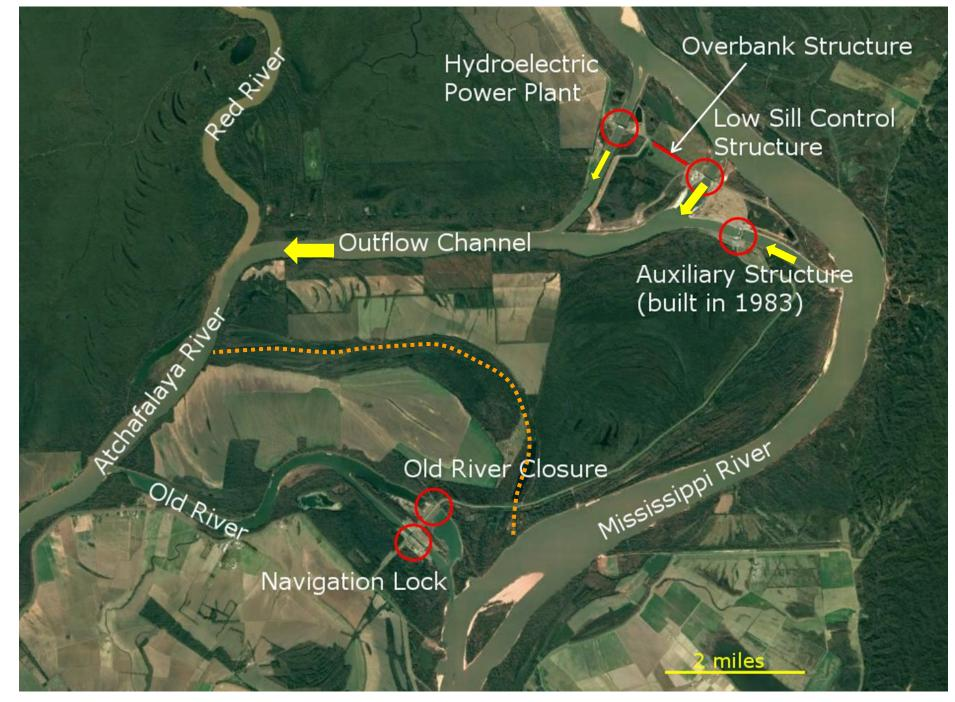


Fig. 2 The Old River Control Structure diverts approximately 25% of the Mississippi River flow into the Atchafalaya River.



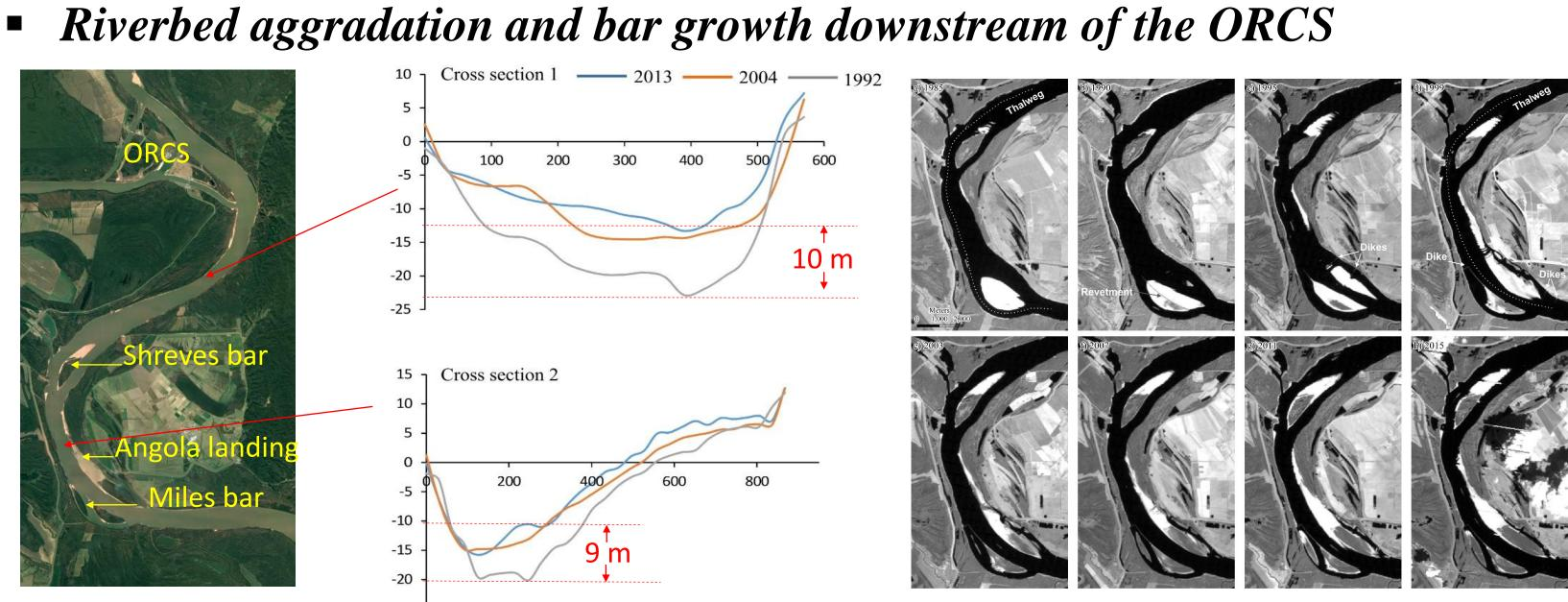


Fig. 3 The riverbed downstream of the Old River Control Structure has elevated significantly (left) and the channel has narrowed by 800 m, affecting the reach's flow capacity. (Joshi & Xu, 2017; Wang & Xu, 2016)



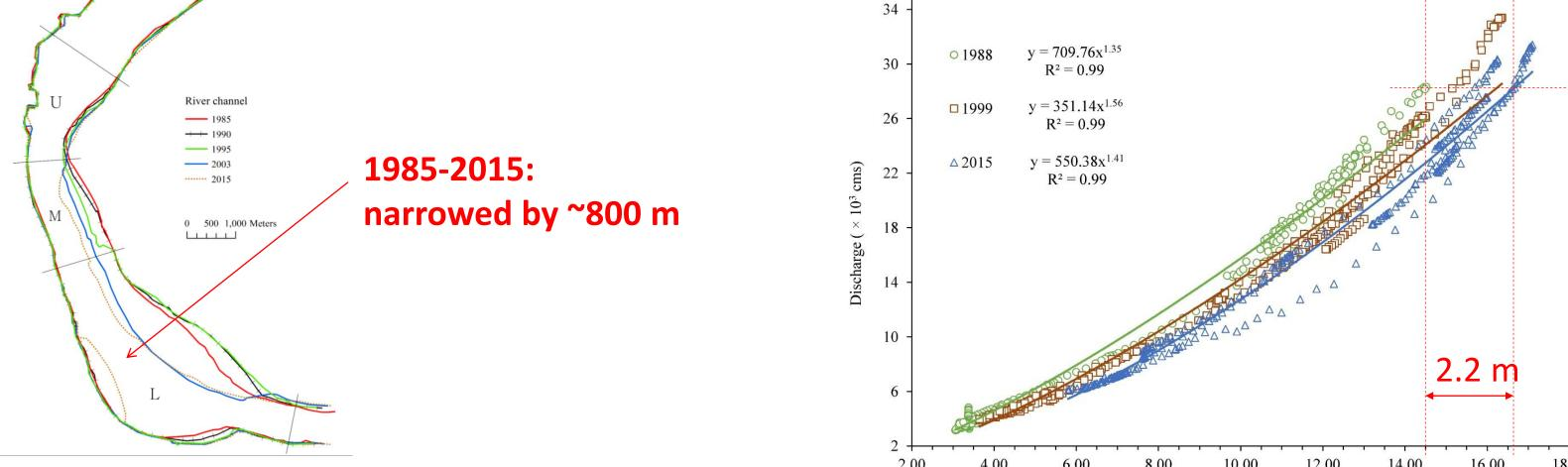


Fig. 4 Channel change downstream of the Old River Control Structure (left) and changes in discharge – stage rating curves at Tarbert Landing gauging station (~10 km downstream the ORCS). (Wang & Xu, 2016)

# Backwater effects

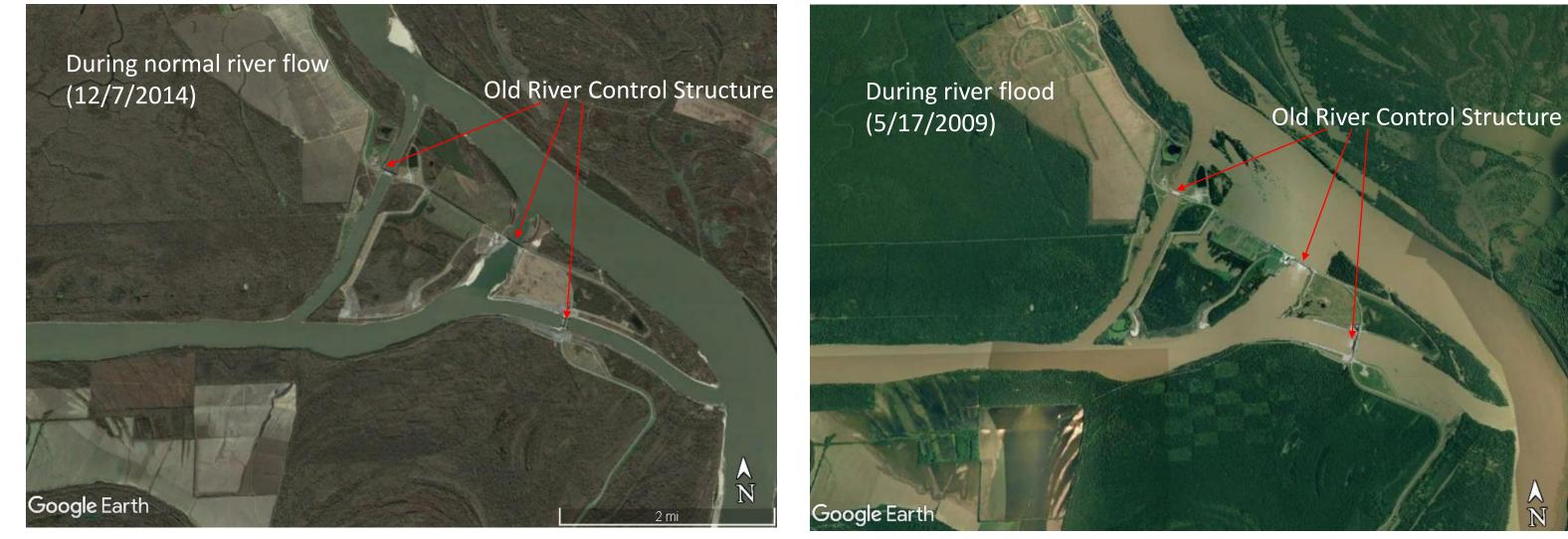
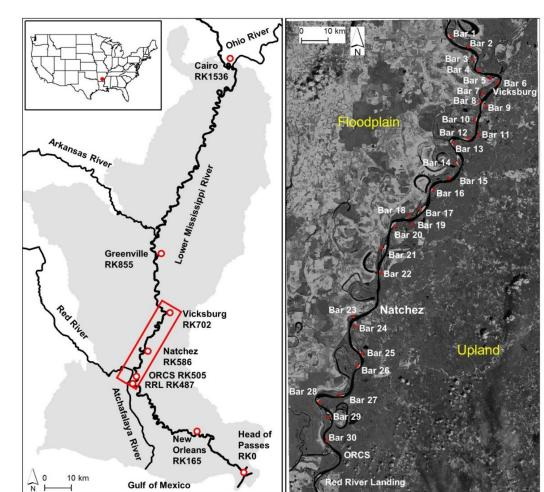


Fig. 5 There have been several major floods in the past decade. Here is just an example showing the Old River Control Structure during the 2009 spring flood.

## • Future threats



Sand store on emerged channel bars immediately upstream of the **ORCS**:

## 530 MT

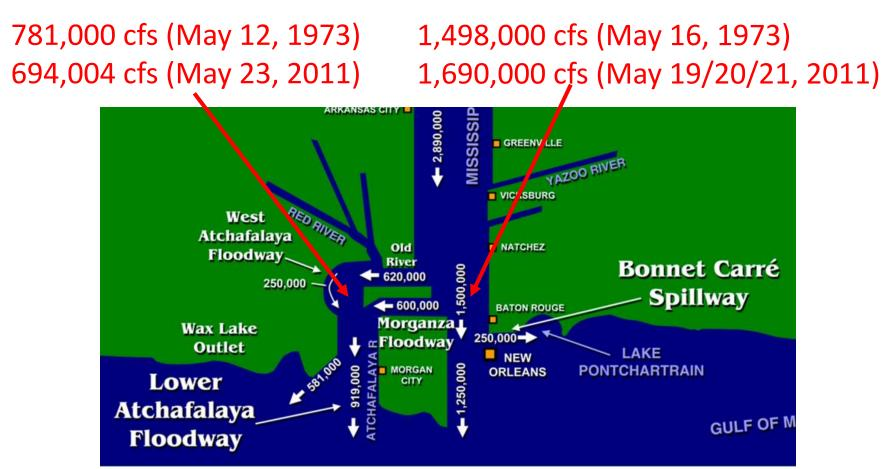


Fig. 6 Large sand storage upstream, whose mobilization could accelerate riverbed aggradation. (Wang & Xu, 2017) increase by 11%-60% by the end of the 21<sup>st</sup> century.

Were the sediment to remain in the Mississippi, the Mississippi would sooner or later change its channel.

## River discharge – stage relation at Tarbert Landing

Fig. 7 The Mississippi River flow has been projected to

# Saltwater intrusion and drinking water crisis

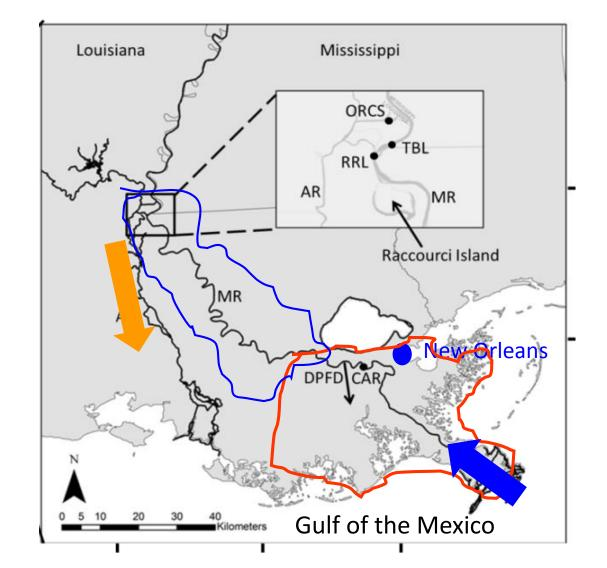
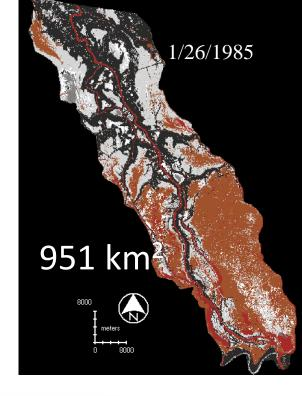


Fig. 8: Immediately affected area (red line) and near-future affected areas if the Mississippi River changed its course.

# Widespread flooding in the Atchafalaya Basin and rapid land creation in the bay



Rapid siltation has taken place in the Atchafalaya River Basin in the past three decades

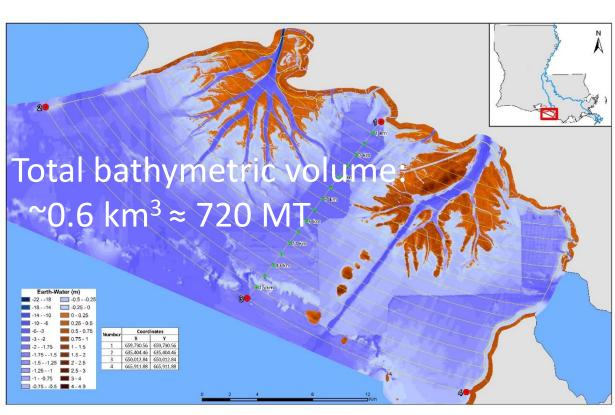


Fig. 9 The Atchafalaya Basin has already silted up (top, Rosen & Xu, 2015) and its bay area would quickly become land if the Mississippi River switched its course to the Atchafalaya (Xu & Mena, in prep).

- system.
- A thorough assessment on trigger points and



2017 American Geophysical Union Fall Meeting, Dec 11-15, New Orleans, LA, USA

- Hans A. Einstein, 1952

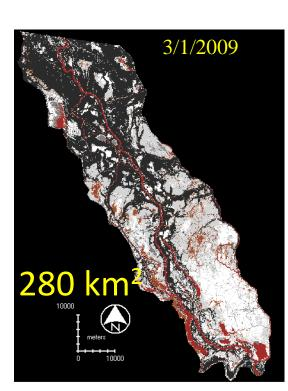
Consequences

**Population potentially affected** 

### ~2 million

Immediate (surface water): a) New Orleans – Metairie – Kenner metropolitan area: ~1.25 million b) Houma-Bayou Cane-Thibodaux metropolitan area: ~0.21 million

Near future (groundwater) a) Baton Rouge area: ~0.2 million b) Along the MR between Baton Rouge and New Orleans: ~0.2 million



Potential annual TSS inflow ~180 MT

Potential annual TSS outflow ~160 MT



# **Closing Thoughts**

Sediment transport has been and will remain the biggest challenge for the management of this large alluvial river

There is a dilemma between the channel aggradation possessing avulsion risk and the high demand on sediment for coastal restoration. Conventional thinking and engineering practices may not have a solution here. socioeconomic effects of a potential Mississippi River course switch is not only necessary, but inevitable (e.g., engineering solutions, risk assessment, emergency preparedness and response, and recovery capabilities).

